HANDS OFF HAWESWATER

The North West Water Authority and Haweswater Action Committee



The North West Water Authority (NWWA) was created by Act of Parliament in 1974. Charged with reviewing the available water supply, the NWWA concluded that there was insufficient to meet future needs. In 1976, it announced plans to increase the amount of water it abstracted from several sources including Haweswater. Local people feared that the NWWA would transform Haweswater into 'a vast storage tank', held back by a new, higher dam.

Potentially, the new dam might be 35 metres higher than the existing one built in the 1930s, increasing the reservoir's capacity fourfold. Additional water would be pumped into Haweswater from nearby sources including Ullswater and Staingills.

Construction of the new scheme would be an enormous undertaking, submerging much that remained of Mardale and threatening the access road along the valley, the hamlet of Burnbanks and the Haweswater Hotel.

The NWWA presented their controversial proposals to a public meeting in Bampton Memorial Hall on the 24th February 1977. There was strong opposition and it was immediately decided to form a committee to oppose any enlargement of Haweswater. The Haweswater Action Committee (HAC), a small local group, took on the large, regional power of North West Water.

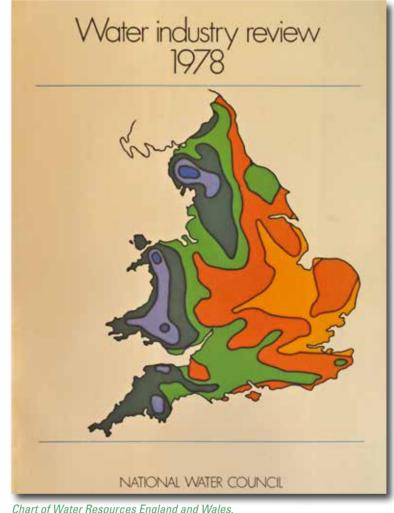
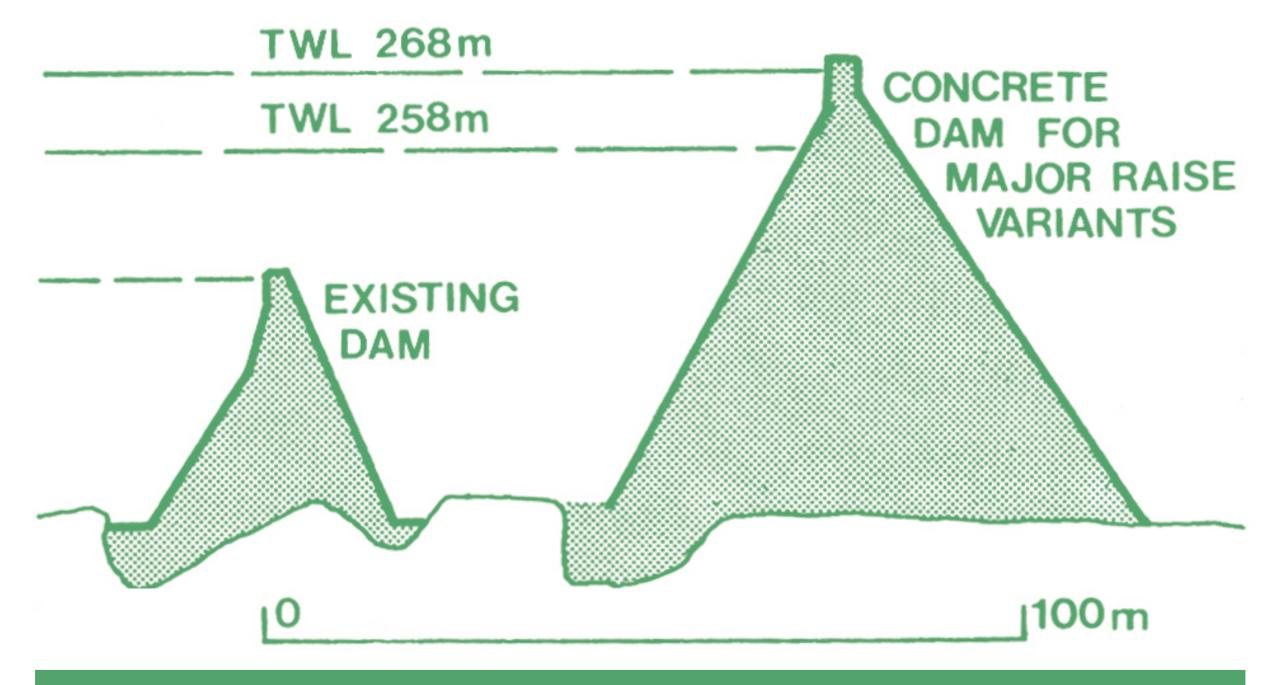


Chart of Water Resources England and Wales

Haweswater Dam. Approximate Cross Sections.

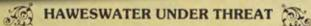


SPARTANS AT THERMOPYLAE

John Stacey likened the situation to the Spartans at Thermopylae.

This small force was arrayed against a stronger more powerful opponent. He urged the *HAC* to 'get in early'. Specific individuals, mostly from Bampton, were invited to join the committee, which included a cross section of the community from farmers to professionals alongside some local landowners.





Once again, the beautiful Mardale Valley may be sacrificed by the North West Water Authority, who are considering construc-ting a new massive earth and rock dam – some sixty feet higher than Nelson's Column - right across the mouth of the valley.

Should this scheme go forward, this glorious wilderness area would be converted into a huge cistern, having water pumped into it from distant sources, to supply consumers even further away, and all this to satisfy a highly questionable need for more water. The Kielder Dam in Northumberland proves that forecasts for water requirements can be wrong, destructive and

A new dam, retaining several times the existing volume of

DESPOILATION DESTRUCTION DISFIGURATION

DISAPPEARANCE of Measand Falls, the trees of Riggindale and the road to Mardale. of valuable grazing land.

of rare primaeval forest

of the existing fellside, producing a sterile white scar up to two hundred feet high, around the walls of the

DROWNING

of yet more of our natural heritage which took millions of years to create, but which a single Act of Parliament

If you are opposed to the Water Authority's proposals, please demonstrate your concern by writing to your M.P. at the House of Commons, London S.W.1., and to the Chairman of the North West Water Authority, Mr Peter Liddell, Dawson House, Great Sankey, Warrington, Cheshire.

For more information, please contact: John Bodger, Secretary, Haweswater Action Committee, The Old Forge, Bampton Grange, Nr. Penrith, Cumbria, Tel: Bampton (STD 093-13) 295.

The Haweswater Action Committee

Mr G. Storey (Chair) Farmer at Millcraggs, Bampton

Mr J. Bodger (Secretary) Parish Clerk, Bampton, Architect

Mr E. Jones (Treasurer) Parish Clerk (retired), Bampton

Mr G. Berry Friends of the Lake District

Mr J. Dunning Lake District

Special Planning Board Mr A. Hall

Businessman, Bampton

Mrs E. Hall Teacher, Bampton

Miss M. Lightburn Member of farming family, Bampton Grange

Mr J. Longmire

Farmer, Bampton and Shap

Mr R. Porter Headteacher, QEGS, Penrith:

Mr D. Raw

Member, Eden D.C.

Headteacher, Bampton Endowed School

Mrs N. Roberts

Civil servant (retired), Bampton Grange

Mr H. Slack

Solicitor, Bampton

Mr H. Smith

Retired, Bampton

Mr J. Stacey (in absentia)

Bampton landowner and London solicitor

Representatives of Cumbria County Council and the Lake District National Park later joined the *HAC* by invitation as well as other landowners including Mr R. Orford who had family links with John Stacey.

UMAAESAAWIEK NWA SCHEME PROTEST

Support sought from visitors

Following their third public meeting on Friday, Bampton night, Parish Council's Haweswater Action Committee are planning to distribute hundreds of leaflets and car stickers to visitors to Haweswater over the Easter Bank Holiday week-end, publicising and protesting at the possible building of a massive earth and rock dam across the mouth of the valley.

Although an announcement from the Water Authority as to the final choice of site is not expected until this Summer, the leaflets will urge visitors to put pressure on the authorities now, by writing to their M.P.'s and to the Water Authority, ex-pressing their objection to any such proposals.

The leaflets will describe how the further drowning of Mardale will create a huge storage "cistern." by pump-ing in water from many miles away, with the added disfiguration of a sterile white scar up to 200 feet high when the cistern empties through drought or draw-off.

Supporters of the Committee will also point out to visitors that the road on which they are standing will be submerged by 100 feet of water.

Other matters discussed at the meeting included a report on the continuing research into water supply, energy conservation and dam safety being conducted by the Parish Council with the help of technical advisers.

Anyone willing to help with the distribution of leaflets at Easter should contact Mr. John Bodger, Old Forge, Bampton Grange.

'GET IN EARLY!'

John Stacey quickly emerged as the principal protagonist.

His energy and drive guided the focus of the *HAC* despite his London base. Sensitive to some local opposition, he emphasised his longstanding family connections with Bampton. His legal knowledge and metropolitan connections in fact proved to be invaluable. 'Get in Early!' was his advice.

The *HAC* needed to use the law effectively and set about gathering as much information about the planning process as possible. John Stacey researched recent planning enquiries since it was felt there would bound to be an Enquiry for the Haweswater scheme. Advice from peers and MPs was sought on procedural matters but the local MP, William Whitelaw, played no part in the campaign, nor did the Lake District Special Planning Board.

Throughout 1977 and 1978, letters were exchanged between the *HAC* and several regional water boards emphasising the need for caution over major projects to increase water supply. At the same time the *HAC* corresponded with organisations and individuals regarded as potential allies or sources of information.

Agencies lobbied were the newly formed Green Alliance, the Country Landowners Association, the Town and Country Planning Association and the Campaign to Protect Rural England. Contact, however, was not always positive. Lord Beaumont (Chair of the Green Alliance) disagreed about tactics and doubted the support the Alliance could offer. The Green Alliance seemed to think that the HAC was fighting a worthy but relatively insignificant battle.

Moreover, John Bodger recalls that the *HAC* was warned of significant local feeling in favour of the NWWA's Haweswater expansion scheme. David Raw, Bampton headmaster, also reminded the *HAC* that there were locals who depended on NWWA for their livelihood and others who hoped further expansion would bring additional employment to the area.







Site of new dam and reservoir

In the view of this Council, such a dam could be described without exaggeration as a monstrous obscenity. With a height of 235 feet, a crest length of 2,000 feet and a volume estimated at not less than 4 million cubic yards, the dam would compete with the Scammonden Dam, West Yorkshire, as the highest, the most massive and the longest high dam in the United Kingdom. It would stand in front of the present dam and dominate the whole of the Bampton Valley. It would be impossible by its sheer bulk to landscape, and would be completely out of scale with the surrounding fells.

MUST MARDALE SUFFER AGAIN?

The HAC began to shift the emphasis of its arguments to environmental questions.

The *HAC* set out to assess and calculate the environmental impact of the proposed new dam and enlarged reservoir. From the outset John Bodger's view was that environmental impact would be crucial to the argument.

In 1978, the *HAC* produced a key document 'Water Conservation – A New Strategy:
The Case for Conservation'. The *HAC* argued that water conservation rather than new construction was the way forward. It highlighted wastage through leaks in pipelines and stressed the need to conserve supplies as well as to control demand. It emphasised a recent National Water Council's report, 'Paying for Water' which suggested that reductions of up to 20% in consumption were possible through effective metering.

The *HAC* continued to stress the potential disruption to local communities and the damage to landscape and ecology any RUNNING WATER'S A WASTE expansion of Haweswater would bring. It also commissioned a detailed study of the energy inputs that would be required to operate the proposed pumping system and maintain water levels in the enlarged Haweswater reservoir. The *HAC* came to place environmental impact at the centre of its campaign. And you needn't flush every time easy on the water. please LOO 'GOVERNOR' BRINGS 16 pc WATER SAVING A system which involves fitting household lavatories with simple devices that use much less water was disclosed by Wessex Water Authority yesterday. Results have been so successful that the authority may convert all lavatories in the region. A year ago lavatories of 100 houses at Melksham, Wilts, were converted after it was dis-

LOCAL PROTEST TO ENVIRONMENTAL CAMPAIGN

The HAC began as a small protest group organised and led by local people.

Similar groups were simultaneously protesting against plans to abstract more water from other Lake District sources, but each operated virtually independently. For example, the *HAC* was aware of the Borrow Beck Action Group and had a copy of their 1979 leaflet 'No Reservoir in Borrow Beck' but neither group took communication any further. Some individual members of the *HAC* did go on to become involved in other local groups. Geoffrey Berry was one and he later wrote 'A Tale of Two Lakes' (1982), which detailed a parallel campaign to protect Ennerdale Water and Wastwater from inundation for water abstraction.

GEOFFREY BERRY

HAC records show how a local protest became an environmental campaign. The committee's use of terms such as 'environmental impact' were innovative in the late 1970s and the measured way it drew upon issues such as wastage and energy requirements was highly significant in the development of environmental decision making.

In December 1979, the NWWA withdrew its proposals to enlarge Haweswater. Its decision seems to have been influenced by a general economic decline that resulted in reduced demand for water from the northwest's contracting industrial base. There was no reference to the HAC in the NWWA's final statement but the Committee felt that it had fought a sound campaign. Responding to the decision, John Stacey wrote to Andrew F. Bennett, a Manchester MP and member of the House of Commons Environment Select Committee. He expressed the view that although it was unlikely that Haweswater would be threatened further, the cause of water conservation had to remain a key issue.

